

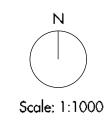


CASCADE PLACE

ROAD DEDICATION AREA 2.13 HECTARES (5.260 ACRES)

OKANAGAN RAIL TRAIL

DEVELOPMENT AREA 3.93 HECTARES (9.72 ACRES)



DEVELOPMENT AREA 0.49 HECTARES (1.217 ACRES)

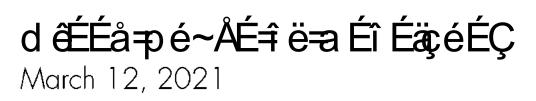
PARK DEDICATION AREA 2.27 HECTARES (5.615 ACRES)

1097 Dilworth Drive - Kelowna, BC L1/8

ENTERPRISEWAY

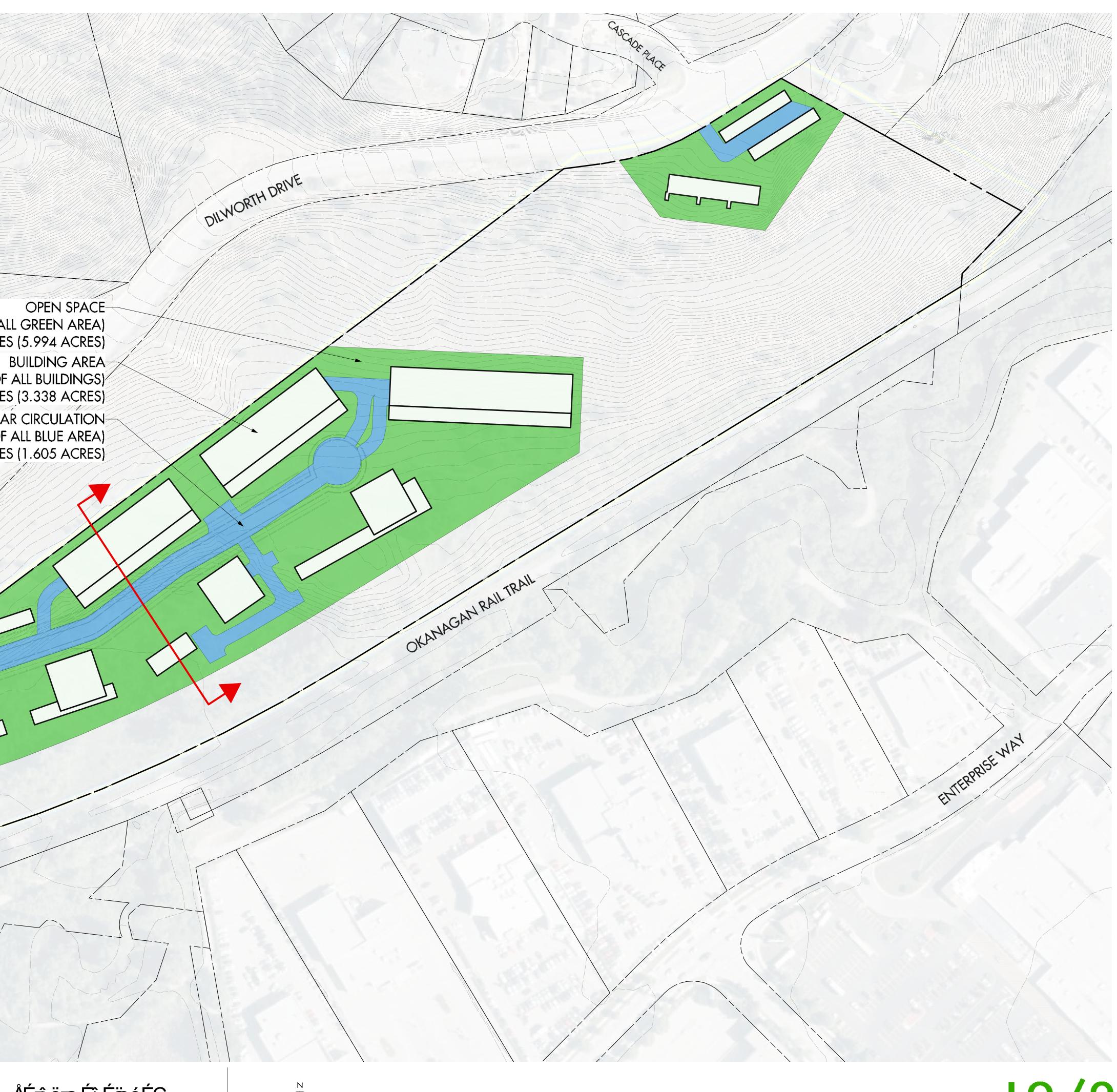


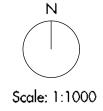
T



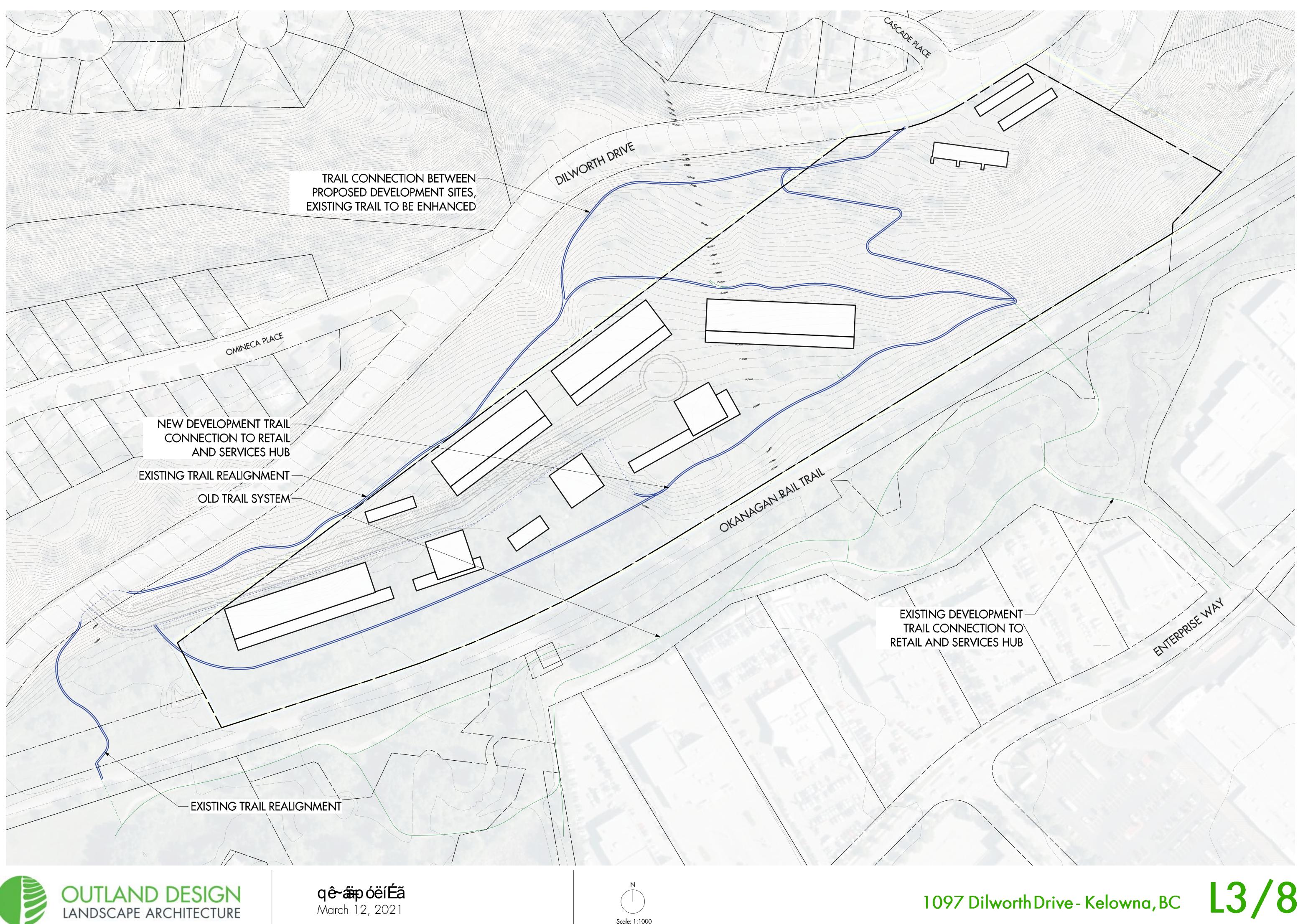
(INCLUSIVE OF ALL GREEN AREA) 2.43 HECTARES (5.994 ACRES) (INCLUSIVE OF ALL BUILDINGS) 1.35 HECTARES (3.338 ACRES) OMINECA PLACE VEHICULAR CIRCULATION (INCLUSIVE OF ALL BLUE AREA) 0.64 HECTARES (1.605 ACRES)

1





1097 Dilworth Drive - Kelowna, BC L2/8



Scale: 1:1000









1097 Dilworth Drive - Kelowna, BC L4/8





TUTT STREET TOWNHOME FRONTAGE PRECEDENT



SIMON FRASER ROAD PROFILE PRECEDENT



Section March 12, 2021 Scale: 1:75



SKAHA BLUFFS PATIO PRECEDENT

SIMON FRASER ROAD PROFILE PRECEDENT



SKAHA BLUFFS GARAGES PRECEDENT












1097 Dilworth Drive - Kelowna, BC L6/8







1097 Dilworth Drive - Kelowna, BC L7/8















1097 Dilworth Drive - Kelowna, BC L8/8